

#### PORTS AND YACHTING DIRECTORATE

# **LOCAL NOTICE TO MARINERS No 194 of 2023**

Our Ref: **TM/PYD/132/89** 

18 October 2023



Transport Malta

Malta Transport Centre, Triq Pantar, Ħal Lija, LJA 2021 Malta

Tel: (356) 2122 2203 Fax: (356) 2125 0365 Email: info.tm@transport.gov.mt

www.transport.gov.mt

## Filming from different localities – Count of Monte Cristo

The Ports and Yachting Directorate, Transport Malta, notifies all mariners and sea vessel operators that filming activities will take place at different localities.

Filming will take place on the listed dates and time at each of the following locality.

## At Riviera Beach - Għajn Tuffieħa.

Filming is scheduled to be carried out on Thursday 26<sup>th</sup> October 2023 between 0600 hours and 2000 hours, as shown on the attached chart 1.

LATITUDE (N) LONGITUDE (E) A 35° 55′.699 014° 20′.626

#### At II-Matz - Comino.

Filming is scheduled to be carried out on Monday 30th October 2023 between 0600 hours and 2000 hours, as shown on the attached chart 2.

LATITUDE (N) LONGITUDE (E) B 36° 00'.380 014° 19'.627

## At South Quay - Cirkewwa.

Filming is scheduled to be carried out on Monday 30<sup>th</sup> October 2023 and on Monday 6<sup>th</sup> November 2023, between 0600 hours and 2000, as shown on the attached chart 3.

LATITUDE (N) LONGITUDE (E) C 35° 59'.176 014° 19'.780









#### At Gnejna Bay

Filming is scheduled to be carried out on Monday 6<sup>th</sup> November 2023, between 0600 hours and 2000, as shown on the attached chart 4.

LATITUDE (N) LONGITUDE (E) D 35° 55'.231 014° 20'.477

Gnejna bay is closed for the general public on Monday 6th November 2023.

Due to the above, owners of vessels that are moored or have a mooring within the area bounded by the imaginary line 1, 2 and the intermediate coastline, are to remove these vessels, and all moorings by Sunday 5<sup>th</sup> November 2023.

Any vessels and moorings that are left in the area after the stipulated date will be removed at the expense of their owner. No liability whatsover will be accepted by the Authority for any damage that may be caused while removing the said vessels and moorings.

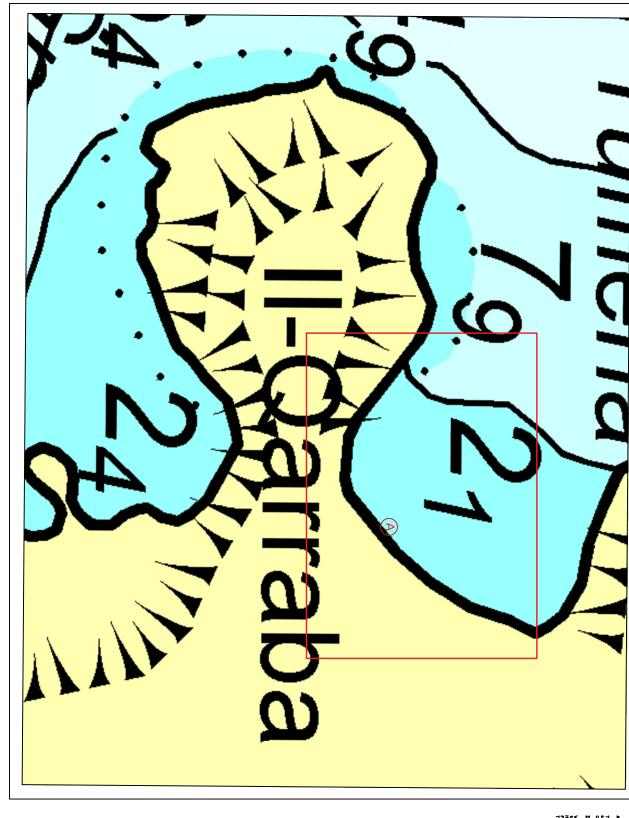
Failure to comply with the above directions may be subject to legal proceedings.

During the days and time mentioned above, for filming purposes, a clear background, is being requested. Consequently, vessels and boats transiting these areas, shall, except in the case of emergency, not moor, drop anchor or remain underway.

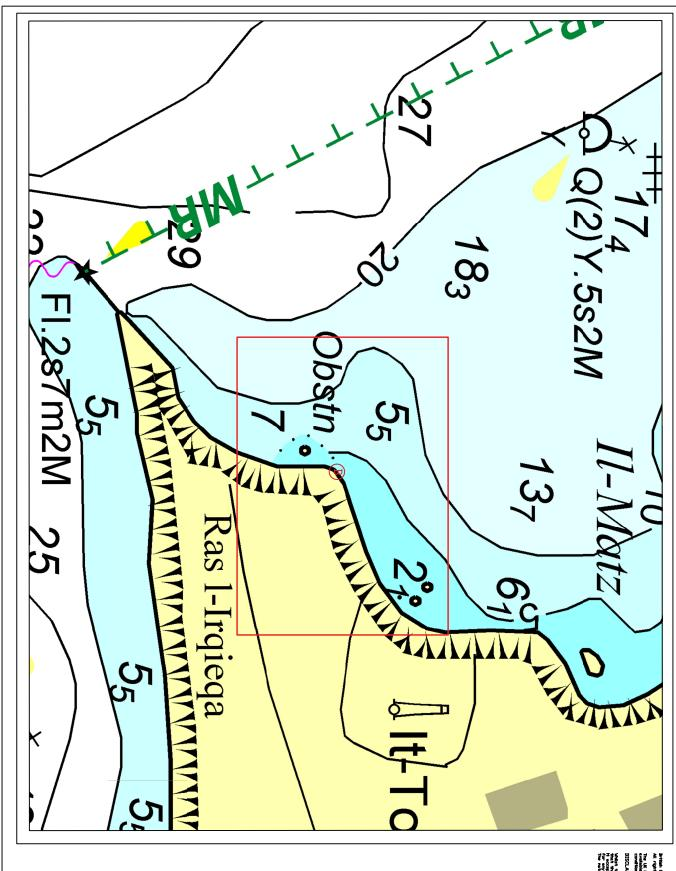
Mariners navigating in the vicinity of the indicated area on the mentioned dates and time are to keep watch on VHF Channel 12 / 16 and are to cooperate with the filming crew and/or any enforcement officers in the areas.

Any instructions issued on VHF channel 12 / 16 by Valletta VTS are to be complied with.

Charts affected: **BA 211A, 2537, 2538** 



Prints Course Cognitive 1970, 1980,

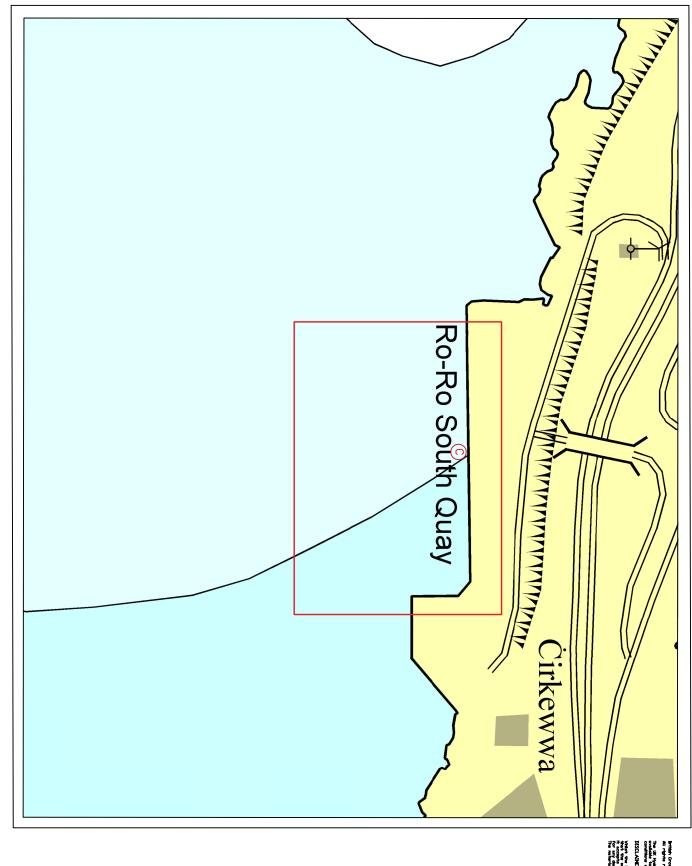


tish Crom Copyright 1970, 1980, 1980, 1980, 1989, 2000.

Rights reserved

Lik Hydrographic Diffice makes the accompanying data
Makkar to Transport haits under the terms and
militain of Transport haits under the terms and

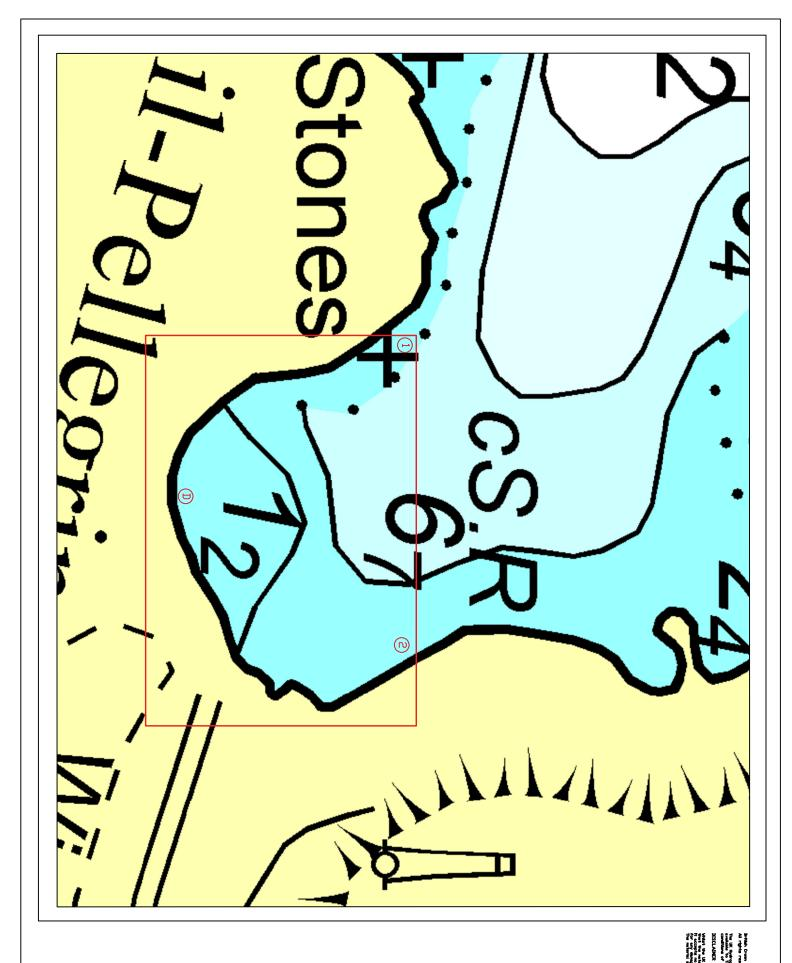
Chart 2



British Crom Copyright 1978, 1980, 1986, 1988, 1999, 2000.

All rights reserved

The LLI histographic Diffice nales the accompaning data constitute of functions that surface the terms and constitute of agreement 10 1427



projek (Difter mises the ecompanying de reagent Nata under the terms and agreement 10 1627/88950/II.

Hydrographic Differ has endeavoured to this applied is advant for the purpose lability (to the manhum estent in privilete