

PORTS AND YACHTING DIRECTORATE

#### LOCAL NOTICE TO MARINERS Nº 183 of 2023

Our Ref: TM/PYD/83/97

29 September 2023



#### **Transport Malta**

Malta Transport Centre Marsa, MRS 1917 Malta

Tel: (356) 2122 2203 Fax: (356) 2125 0365 Email: info.tm@transport.gov.mt

www.transport.gov.mt

#### Roberts Cup – Como to Malta Seaplane Rally - 2023

The Ports and Yachting Directorate, Transport Malta, notifies that the Malta Seaplanes Association in collaboration with Aero Club Como will be organising the Roberts Cup -Como to Malta Seaplanes Rally between Friday 6th October 2023 and Sunday 8th October 2023. Part of the rally will be held in the Grand Harbour, Qalet Marku and II-Fliegu ta' Kemmuna.

The flying displays over the Grand Harbour will be held as follows:

Within the display area A, B, C and D, as shown on the attached chart.

POSITION	LATITUDE (N)	LONGITUDE (E)	
А	35°53'.578	014°30'.785	
В	35°53'.509	014°30'.847	
С	35°53'.213	014°30'.550	
D	35°53'.284	014°30'.490	
Saturday 7 <sup>th</sup> October 2023 Sunday 8 <sup>th</sup> October 2023		between 0730 hours and 0900 hours and between 1700 hours and 1800 hours. between 0730 hours and 0845 hours and	
-		between 1630 hours and 1800 hours.	

The flying displays over Qalet Marku and II-Fliegu ta' Kemmuna will be held as follows:

Within the display area E, F, G and H at Qalet Marku and I, J, K and L at II-Fliegu ta' Kemmuna, as shown on the attached chart.

POSITION	LATITUDE (N)	LONGITUDE (E)
E	35°57'.315	014°26'.950
F	35°56'.850	014°27'.483
G	35°57'.017	014°27'.550
Н	35°57'.483	014°27'.183
I	35°59'.783	014°21'.400
J	35°59'.467	014°20'.450
K	35°59'.717	014°20'.283
L	36°00'.000	014°21'.200





Saturday 7<sup>th</sup> October 2023 Sunday 8<sup>th</sup> October 2023 between 0730 hours and 0900 hours. between 0730 hours and 0845 hours.

In the event of adverse weather conditions on both days, the events may be postponed until:

Monday 9th October 2023

between 0730 hours and 0915 hours and between 1600 hours and 1800 hours.

All timings are in Local Time.

The displays will consist mainly of landing and take-off maneuvers which will be held within the above-mentioned areas. Mariners are hereby informed that during the dates and times mentioned traffic movements will be restricted.

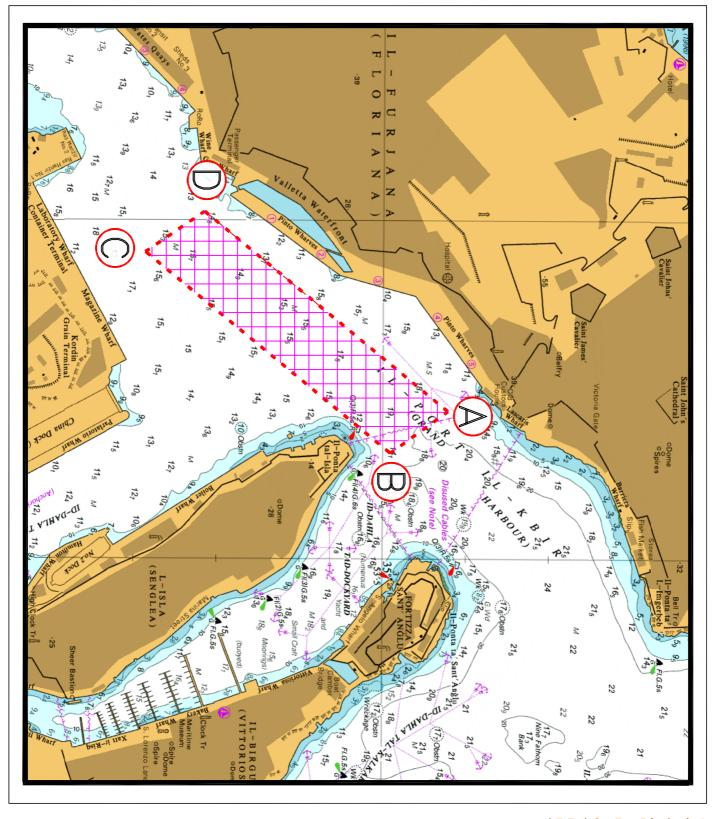
Valletta VTS will be managing the movement of vessels, on VHF channel 12 within the Grand Harbour.

Mariners are advised to keep a sharp lookout and navigate with caution when in the vicinity, on the stipulated dates and times.

They are to cooperate with the organisers and to comply with any instructions issued on VHF channel 12 and/or 16 by Valletta VTS and by any Enforcement Personnel on site.

Positions are in WGS 84 Datum.

Chart affected: BA Charts 211, 177, 2537, 2538



## Chart A

British Crown Copyright 1970, 1983, 1986, 1988, 1999, 2000
All rights reserved.

The UK Hydrographic Office makes the accompanying data Available to Malta Maritime Authority (Transport Malta) Under the terms and conditions of agreement HO 1427/020930/01.

## DISCLAIMER

Whilst the UK Hydrographic Office has endeavoured to ensure That the material supplied is suitable for the purpose described, It accepts no liability (to the maximum extent permitted by law) For any damage or loss of any nature arising from its use. The material supplied is used entirely at the Recipient's own risk.

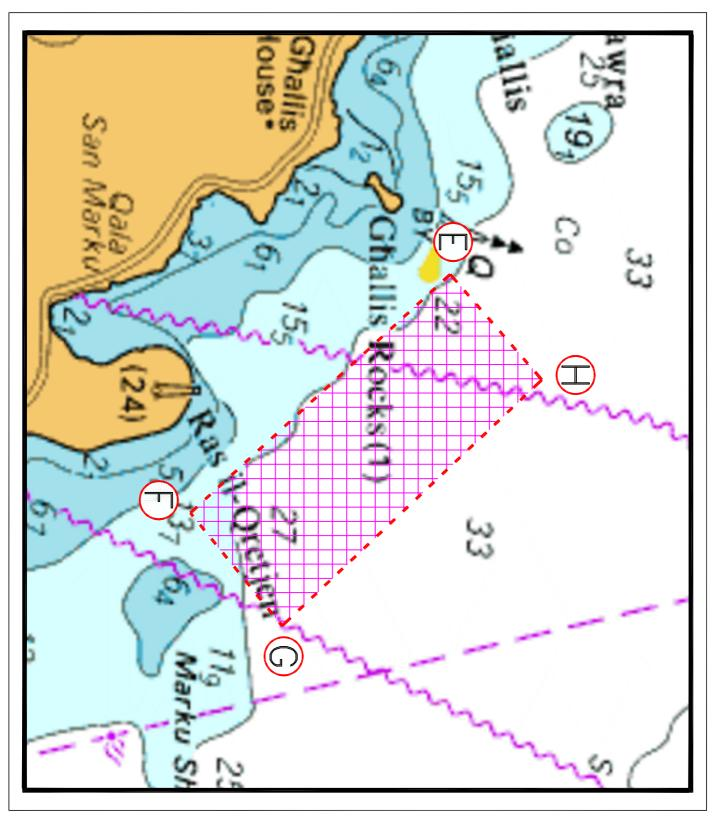


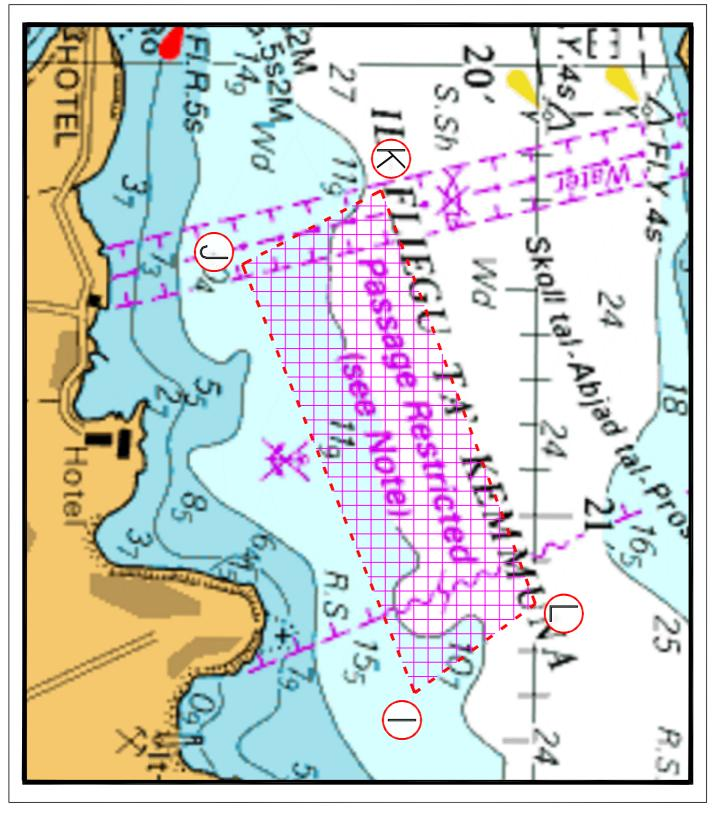
Chart B

© British Crown Copyright 1970, 1983, 1986, 1988, 1999, 2000 All rights reserved.

The UK Hydrographic Office makes the accompanying data Available to Malta Maritime Authority (Transport Malta) Under the terms and conditions of agreement HO 1427/020930/01.

### DISCLAIMER

Whilst the UK Hydrographic Office has endeavoured to ensure That the material supplied is suitable for the purpose described, It accepts no liability (to the maximum extent permitted by law) For any damage or loss of any nature arising from its use. The material supplied is used entirely at the Recipient's own risk.



© British Crown Copyright 1970, 1983, 1986, 1988, 1999, 2000 All rights reserved.

The UK Hydrographic Office makes the accompanying data Available to Malta Maritime Authority (Transport Malta) Under the terms and conditions of agreement HO 1427/020930/01.

## DISCLAIMER

Whilst the UK Hydrographic Office has endeavoured to ensure That the material supplied is suitable for the purpose described, It accepts no liability (to the maximum extent permitted by law) For any damage or loss of any nature arising from its use. The material supplied is used entirely at the Recipient's own risk.

# Chart C