





PORTS AND YACHTING DIRECTORATE

LOCAL NOTICE TO MARINERS No 191 of 2022

Our Ref: TM/PYD/83/97

27 October 2022



Transport Malta

Malta Transport Centre, Triq Pantar, Ħal Lija, LJA 2021 Malta

Tel: (356) 2122 2203 Fax: (356) 2125 0365 Email: info.tm@transport.gov.mt

www.transport.gov.mt

OTILLO - Swimrun World Series 2022

The Ports and Yachting Directorate, Transport Malta, notifies mariners that the OTILLO Swimrun World Series 2022 will be held on Saturday 5th November 2022. There will be safety boats in each individual swim at all times.

There will be three races, and all will be starting and finishing at II-Bajja tal-Mixquqa (Golden Sands). There will be approximately 500 participants, taking part in the races.

The swimming part of the Experience Malta 2022 will follow the route (as shown on the attached chart 1) and will be as follows:

Swim between points

Start and finish time of the individual swim

from 1A to 1B 1115 hours and 1231 hours, from 1C to 1D 1204 hours and 1256 hours and from 1E to 1F 1220 hours and 1325 hours.

The swimming part of the Sprint Malta 2022 will follow the route (as shown on the attached chart 2) and will be as follows:

Swim between points

Start and finish time of the individual swim

from 2A to 2B 1100 hours and 1123 hours, from 2C to 2D 1130 hours and 1216 hours, from 2E to 2F 1146 hours and 1241 hours and from 2G to 2A 1228 hours and 1420 hours.





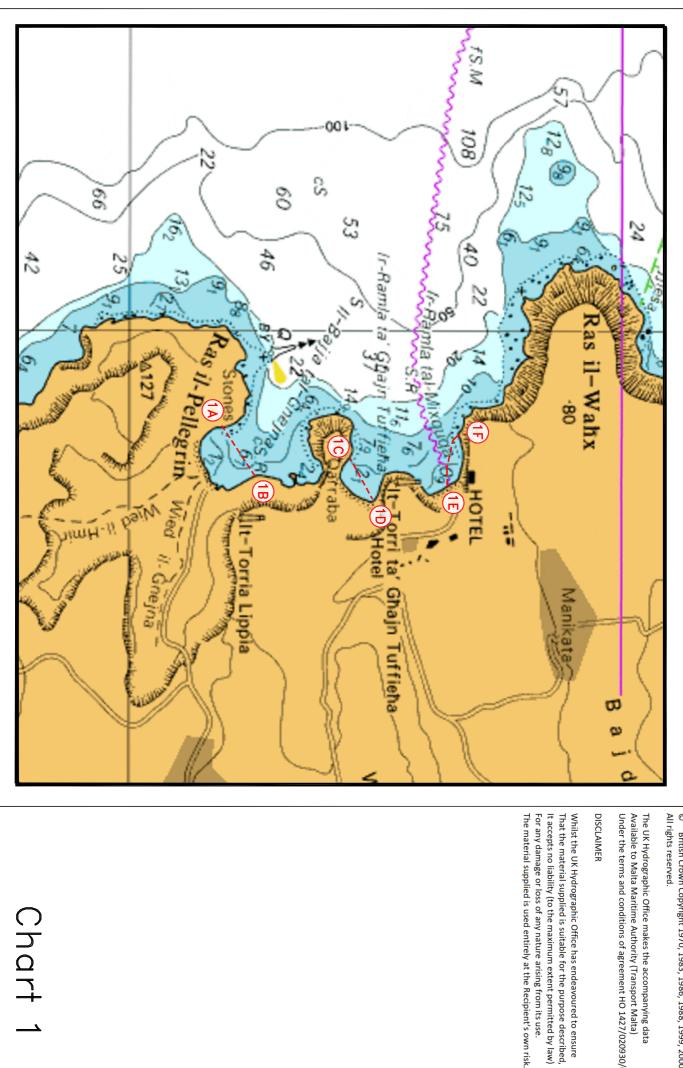
The swimming part of the World Series Malta 2022 race will follow the route (as shown on the attached chart 3) and will be as follows:

Swim between points	Start and finish time of the individual swim
from 3A to 3B	0800 hours and 0817 hours,
from 3C to 3D	0824 hours and 0859 hours,
from 3E to 3B	0836 hours and 0919 hours,
from 3F to 3G	0910 hours and 1034 hours,
from 3H to 3I	0923 hours and 1054 hours,
from 3J to 3K	0940 hours and 1128 hours,
from 3L to 3M	0949 hours and 1201 hours,
from 3N to 3O	1012 hours and 1250 hours,
from 3P to 3Q	1035 hours and 1324 hours,
from 3R to 3S	1041 hours and 1337 hours,
from 3T to 3U	1047 hours and 1352 hours,
from 3V to 3W	1103 hours and 1427 hours,
from 3X to 3Y	1132 hours and 1518 hours and
from 3Z to 3A	1146 hours and 1613 hours.

Mariners are advised to keep a sharp lookout and navigate at slow speed, they are to keep well clear of the areas during the stipulated date and times, giving the swimmers and support vessels a wide berth.

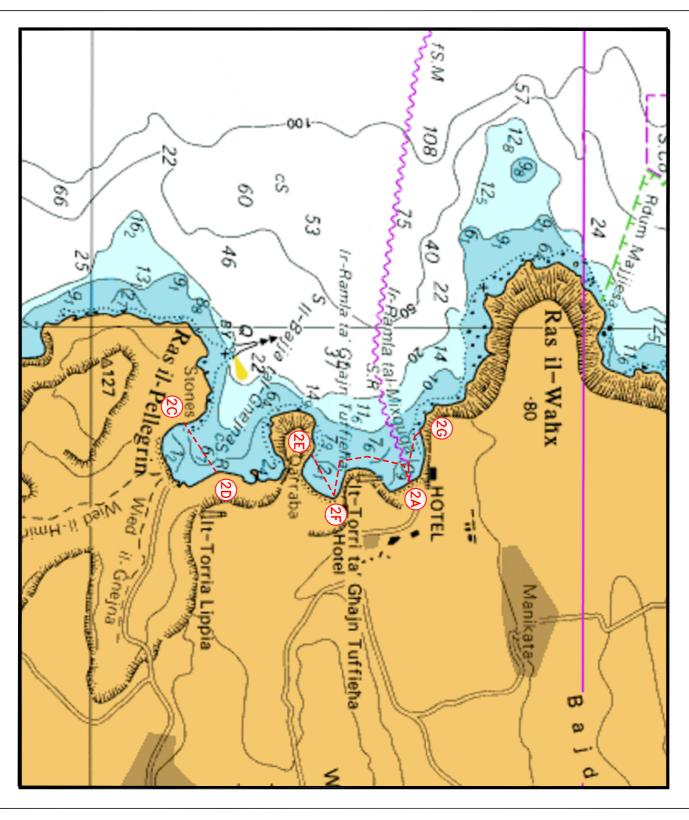
Mariners are to comply with instructions issued on VHF channel 12 and/or 16 by Valletta VTS and by any Enforcement Personnel on site.

Charts affected: **BA 211, 2537 and 2538**



© British Crown Copyright 1970, 1983, 1986, 1988, 1999, 2000 All rights reserved.

Whilst the UK Hydrographic Office has endeavoured to ensure That the material supplied is suitable for the purpose described, Under the terms and conditions of agreement HO 1427/020930/01. It accepts no liability (to the maximum extent permitted by law) For any damage or loss of any nature arising from its use. DISCLAIMER



© British Crown Copyright 1970, 1983, 1986, 1988, 1999, 2000 All rights reserved.

The UK Hydrographic Office makes the accompanying data Available to Malta Maritime Authority (Transport Malta)

Under the terms and conditions of agreement HO 1427/020930/01.

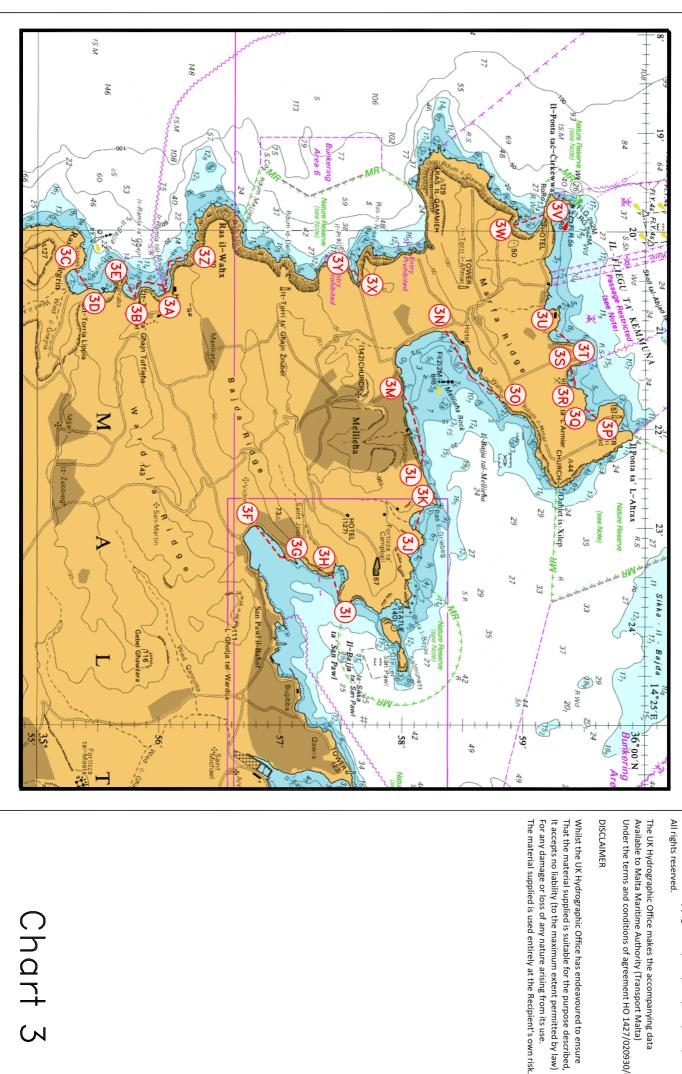
DISCLAIMER

Whilst the UK Hydrographic Office has endeavoured to ensure

That the material supplied is suitable for the purpose described,

It accepts no liability (to the maximum extent permitted by law) For any damage or loss of any nature arising from its use. The material supplied is used entirely at the Recipient's own risk.

Chart 2



It accepts no liability (to the maximum extent permitted by law) Whilst the UK Hydrographic Office has endeavoured to ensure That the material supplied is suitable for the purpose described, Under the terms and conditions of agreement HO 1427/020930/01. Available to Malta Maritime Authority (Transport Malta) The UK Hydrographic Office makes the accompanying data DISCLAIMER

Chart 3