





### PORTS AND YACHTING DIRECTORATE

## **LOCAL NOTICE TO MARINERS No 174 of 2021**

Our Ref: **TM/PYD/83/97** 

02 November 2021



# **Transport Malta**

Malta Transport Centre, Triq Pantar, Ħal Lija, LJA 2021 Malta

Tel: (356) 2122 2203 Fax: (356) 2125 0365 Email: info.tm@transport.gov.mt

www.transport.gov.mt

## OTILLO - Swimrun World Series 2021

The Ports and Yachting Directorate, Transport Malta notifies mariners that the OTILLO Swimrun World Series 2021 will be held between Saturday 6<sup>th</sup> and Sunday 7<sup>th</sup> November 2021. There will be safety boats in each individual swim at all times.

On Saturday 6<sup>th</sup> November 2021 the Experience Malta 2021 and the Sprint Malta 2021 races will be held, they will be starting and finishing at II-Bajja tal-Mixquqa (Golden Sands). There will be approximately 300 participants, taking part in the races.

The swimming part of the Experience Malta 2021 will follow the route (as shown on the attached chart 1) and will be as follows:

Swim between points Start and finish time of the individual swim

from 1A to 1B 1210 hours and 1344 hours, from 1C to 1D 1220 hours and 1412 hours and from 1E to 1F 1236 hours and 1430 hours.

The swimming part of the Sprint Malta 2021 will follow the route (as shown on the attached chart 2) and will be as follows:

Swim between points Start and finish time of the individual swim

from 2A to 2B
from 2C to 2D
from 2E to 2F
from 2G to 2B
from 2G to 2B
from 2H to 2A

1210 hours and 1305 hours,
1240 hours and 1400 hours,
1307 hours and 1500 hours,
1318 hours and 1530 hours. and
1334 hours and 1600 hours.

On Sunday 7<sup>th</sup> November 2021 the World Series Malta 2021 race will be held, the race will be starting and finishing at II-Bajja tal-Mixquqa (Golden Sands). There will be approximately 300 participants taking part in the race.









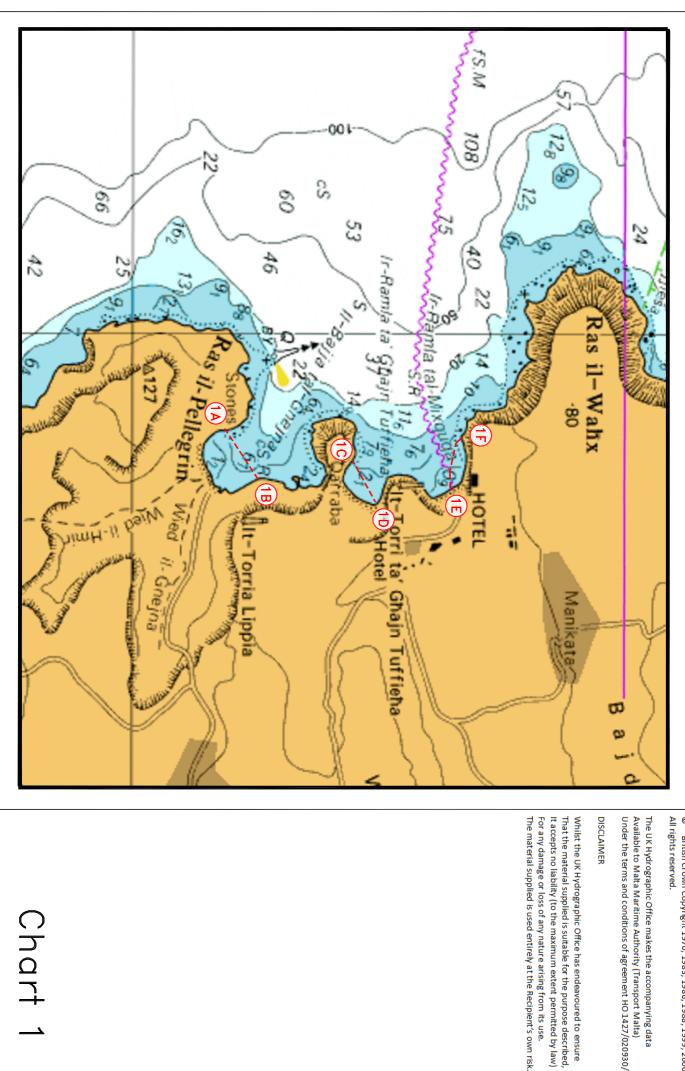
The swimming part of this race will follow the route (as shown on attached chart 3) and will be as follows:

Swim between points	Start and finish time of the individual swim
from 3A to 3B	0820 hours and 0855 hours,
from 3C to 3D	0830 hours and 0920 hours,
from 3E to 3B	0840 hours and 0940 hours,
from 3F to 3G	0915 hours and 1050 hours,
from 3H to 3I	0925 hours and 1055 hours,
from 3J to 3K	0945 hours and 1215 hours,
from 3L to 3M	1000 hours and 1200 hours,
from 3N to 3O	1030 hours and 1330 hours,
from 3P to 3Q	1050 hours and 1400 hours,
from 3R to 3S	1055 hours and 1430 hours,
from 3T to 3U	1105 hours and 1500 hours,
from 3V to 3W	1125 hours and 1510 hours,
from 3X to 3Y	1145 hours and 1550 hours and
from 3Z to 3A	1220 hours and 1630 hours.

Mariners are advised to keep a sharp lookout and navigate at slow speed, they are to keep well clear of the areas during the stipulated dates and times, giving the swimmers and support vessels a wide berth.

Mariners are to comply with instructions issued on VHF channel 12 and/or 16 by Valletta VTS and by any Enforcement Personnel on site.

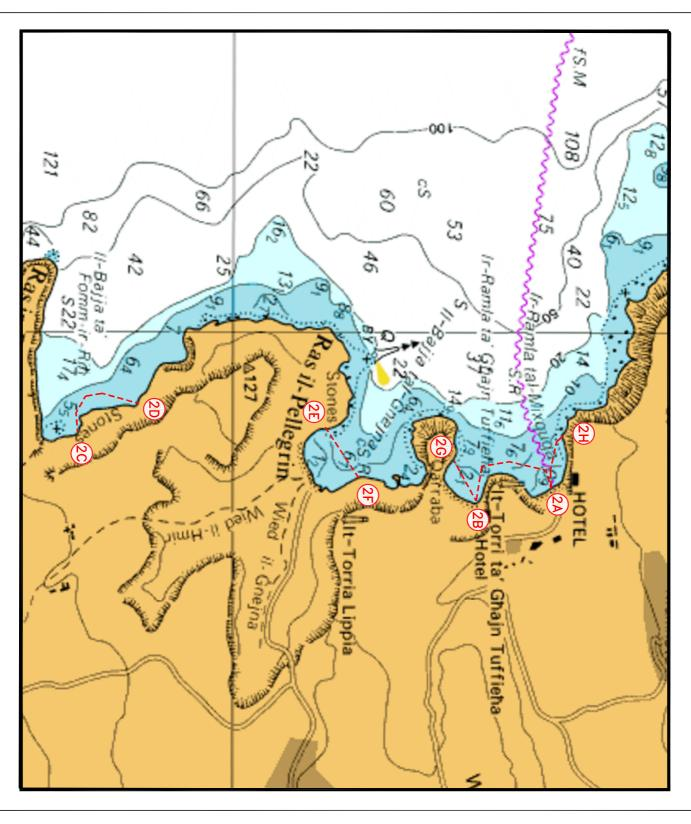
Charts affected: **BA 211, 2537 and 2538** 



All rights reserved. © British Crown Copyright 1970, 1983, 1986, 1988, 1999, 2000

Whilst the UK Hydrographic Office has endeavoured to ensure That the material supplied is suitable for the purpose described, Under the terms and conditions of agreement HO 1427/020930/01. It accepts no liability (to the maximum extent permitted by law) Available to Malta Maritime Authority (Transport Malta) For any damage or loss of any nature arising from its use. DISCLAIMER

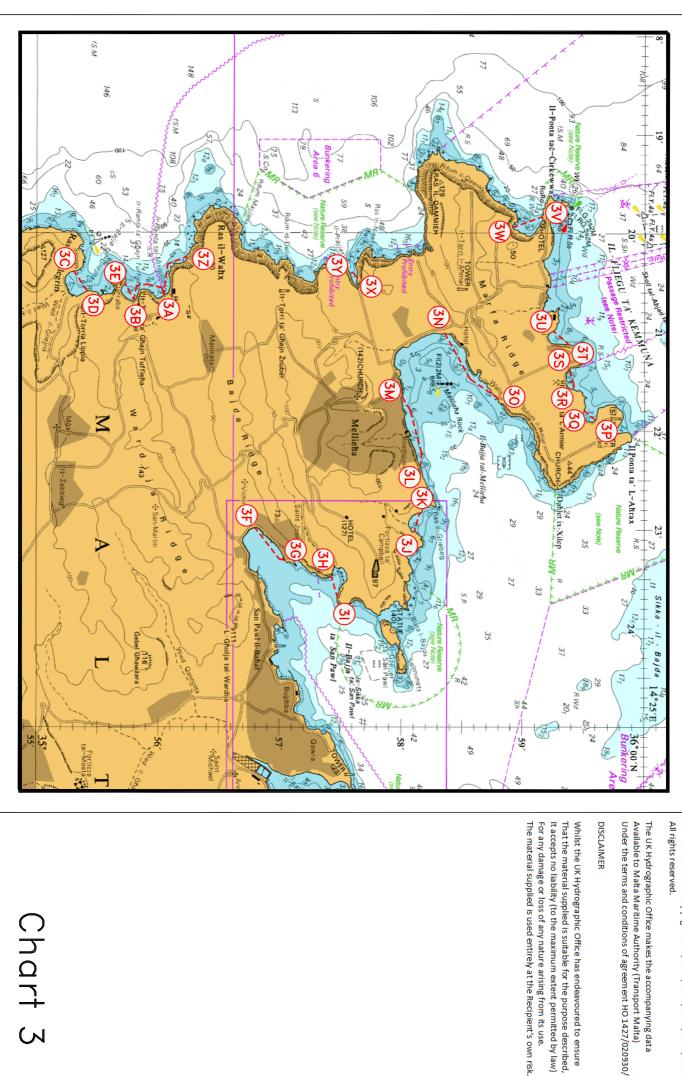
Chart 1



© British Crown Copyright 1970, 1983, 1986, 1988, 1999, 2000 All rights reserved.

The UK Hydrographic Office makes the accompanying data DISCLAIMER Under the terms and conditions of agreement HO 1427/020930/01. Available to Malta Maritime Authority (Transport Malta)

For any damage or loss of any nature arising from its use. The material supplied is used entirely at the Recipient's own risk. Whilst the UK Hydrographic Office has endeavoured to ensure That the material supplied is suitable for the purpose described, It accepts no liability (to the maximum extent permitted by law)



© British Crown Copyright 1970, 1983, 1986, 1988, 1999, 2000 All rights reserved.

It accepts no liability (to the maximum extent permitted by law) Under the terms and conditions of agreement HO 1427/020930/01. Available to Malta Maritime Authority (Transport Malta) Whilst the UK Hydrographic Office has endeavoured to ensure That the material supplied is suitable for the purpose described, The UK Hydrographic Office makes the accompanying data DISCLAIMER

Chart 3