





#### PORTS AND YACHTING DIRECTORATE

## **LOCAL NOTICE TO MARINERS No 147 of 2021**

TM/PYD/132/89 Our Ref:

18 September 2021



## Transport Malta

Malta Transport Centre, Triq Pantar, Hal Lija, LJA 2021 Malta

(356) 2122 2203 (356) 2125 0365 Fax: Email: info.tm@transport.gov.mt

www.transport.gov.mt

### Filming at different localities round Malta - LIBERAME

The Ports and Yachting Directorate, Transport Malta notifies all mariners and owners of vessels, that filming activities will take place at different localities around Malta.

The filming is expected to be carried out as follows:

From Monday 27<sup>th</sup> September 2021 to Friday 1<sup>st</sup> October 2021 between 0600 hours and 1900 hours.

Filming will take place outside Ir-Ramla tac-Cirkewwa from points A and B as shown on attached chart 1 and close to Daħlet ix-Xilep in II-Bajja tal-Mellieħa from point C as shown on attached chart 2.

If adverse weather conditions do not permit filming in any of the above areas, the filming will take place in any of the following locations on the same dates and times.

Outside Rinella from points D and E as shown on attached chart 3 or from off II-Ponta taż- Żongor from points F and G as shown on attached chart 4 or from II-Hoffriet from points H and I as shown on attached chart 5.

The following vessels will be taking part in the filming and all other vessels are to keep away from them during the filming and while in transit.

Farfalla 1, Nautical One, Wilfred, S21569, S22630 and SSR105573

Mariners and owners of vessels are informed that a clear horizon is being requested, therefore, no vessel in the vicinity will be allowed to drop anchor or remain underway while filming is taking place in the respective areas.

Mariners navigating in the vicinity of the indicated areas on the mentioned dates and times are requested to keep watch on VHF Channel 12 and/or 16 and are to cooperate with the filming crew and/or enforcement personnel in the area.



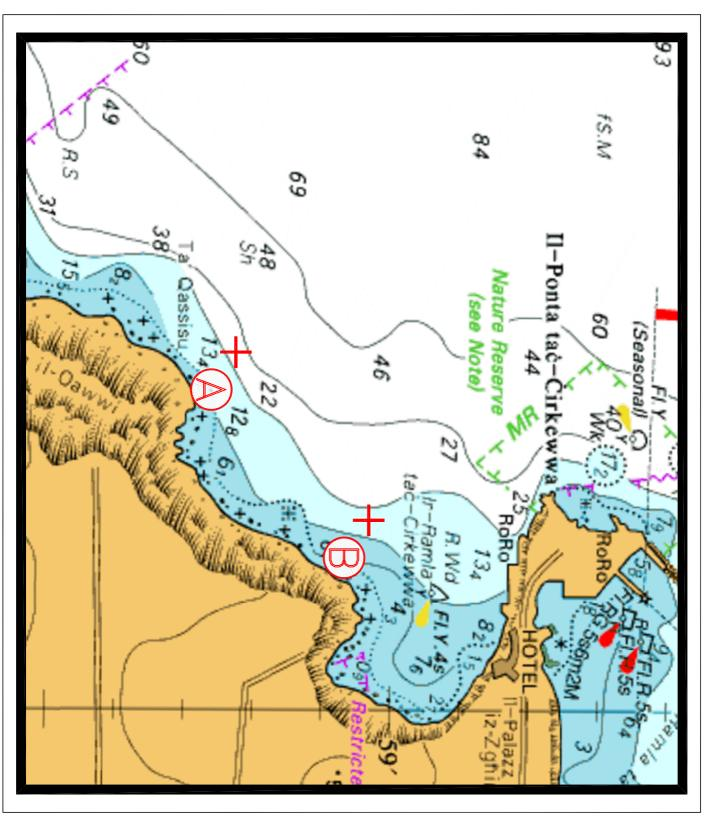






Any instructions issued on VHF channel 12 and/or 16 by Valletta VTS are to be complied with.

Charts affected: **BA 177, 211, 2537, 2538** 

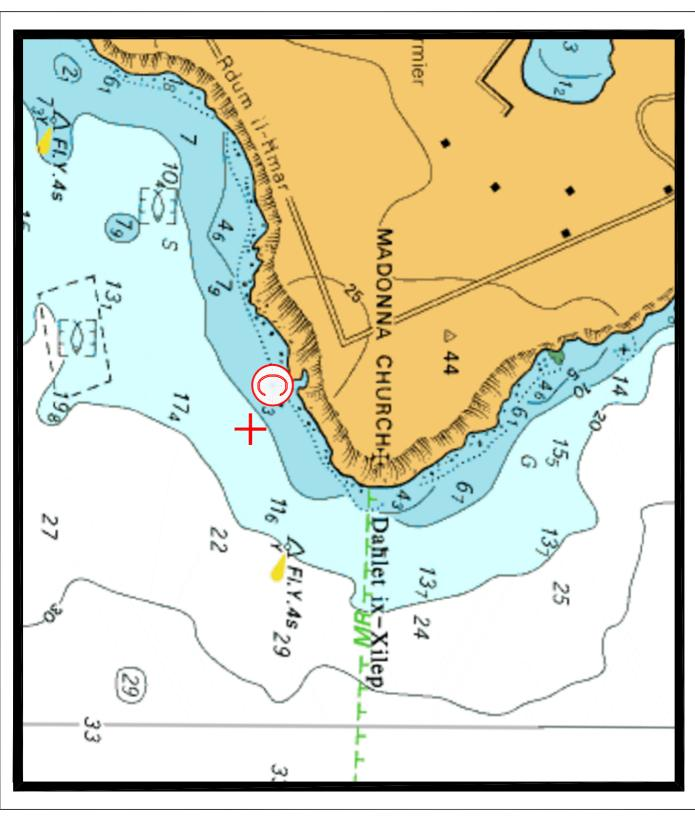


© British Crown Copyright 1970, 1983, 1986, 1988, 1999, 2000 All rights reserved.

The UK Hydrographic Office makes the accompanying data Available to Malta Maritime Authority (Transport Malta) Under the terms and conditions of agreement HO 1427/020930/01.

# DISCLAIMER

Whilst the UK Hydrographic Office has endeavoured to ensure That the material supplied is suitable for the purpose described, it accepts no liability (to the maximum extent permitted by law) For any damage or loss of any nature arising from its use. The material supplied is used entirely at the Recipient's own risk



© British Crown Copyright 1970, 1983, 1986, 1988, 1999, 2000 All rights reserved.

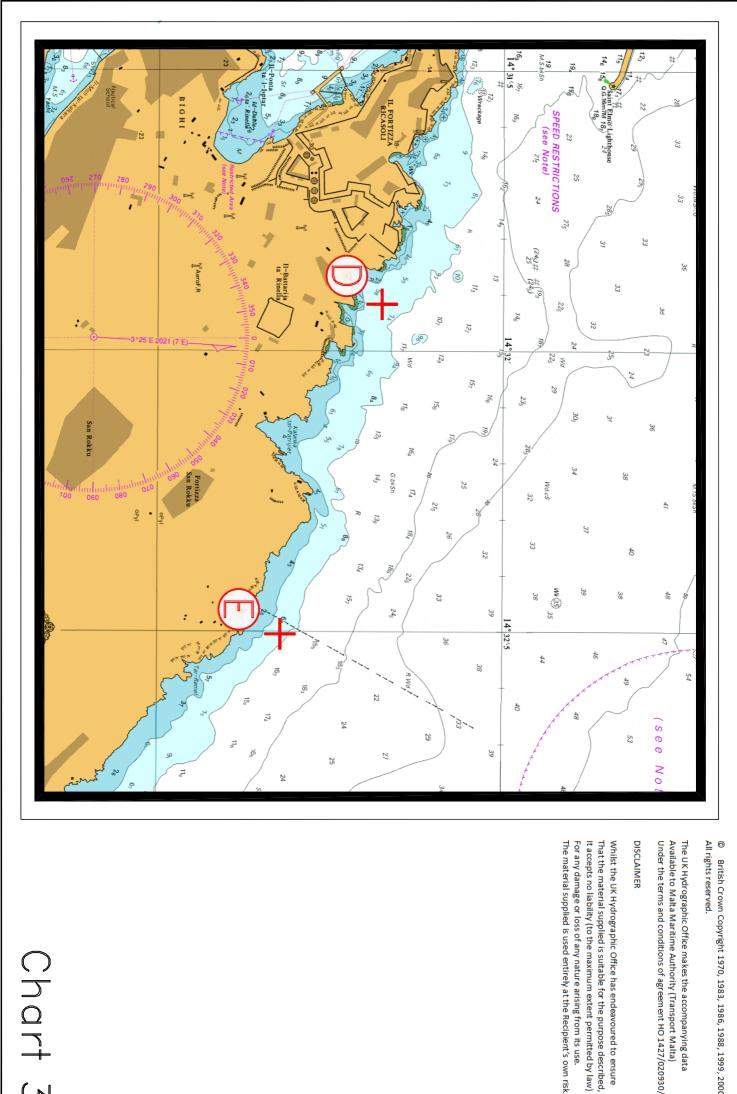
The UK Hydrographic Office makes the accompanying data Available to Malta Maritime Authority (Transport Malta)
Under the terms and conditions of agreement HO 1427/020930/01.

DISCLAIMER

Whilst the UK Hydrographic Office has endeavoured to ensure
That the material supplied is suitable for the purpose described,
It accepts no liability (to the maximum extent permitted by law)

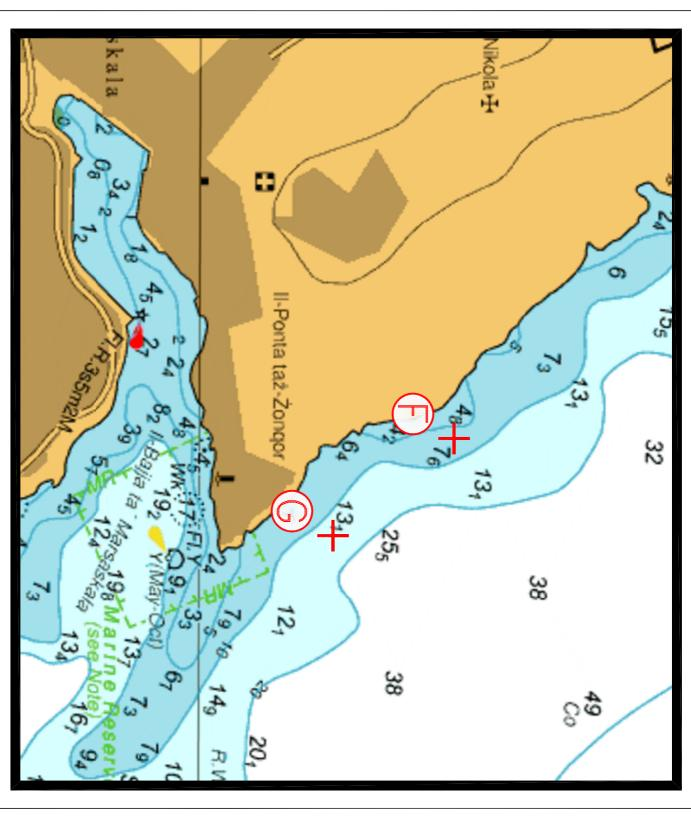
For any damage or loss of any nature arising from its use.

The material supplied is used entirely at the Recipient's own risk



All rights reserved. © British Crown Copyright 1970, 1983, 1986, 1988, 1999, 2000

Under the terms and conditions of agreement HO 1427/020930/01. For any damage or loss of any nature arising from its use. That the material supplied is suitable for the purpose described, It accepts no liability (to the maximum extent permitted by law) DISCLAIMER Available to Malta Maritime Authority (Transport Malta) The UK Hydrographic Office makes the accompanying data Whilst the UK Hydrographic Office has endeavoured to ensure

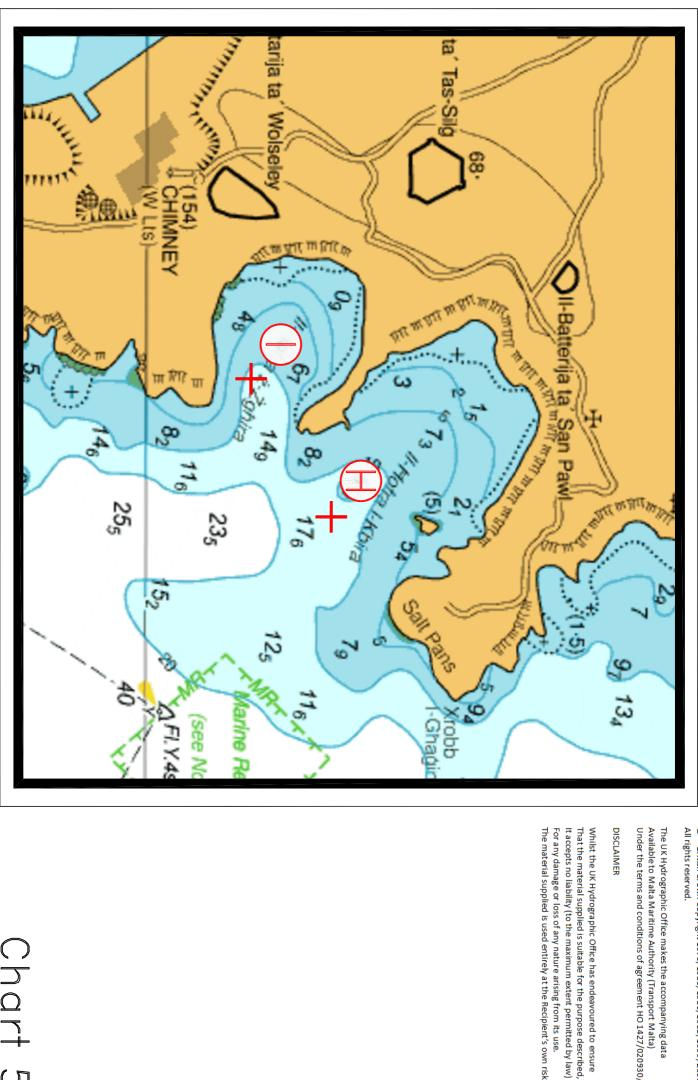


© British Crown Copyright 1970, 1983, 1986, 1988, 1999, 2000 All rights reserved.

The UK Hydrographic Office makes the accompanying data Available to Malta Maritime Authority (Transport Malta) Under the terms and conditions of agreement HO 1427/020930/01.

DISCLAIMER

Whilst the UK Hydrographic Office has endeavoured to ensure That the material supplied is suitable for the purpose described, it accepts no liability (to the maximum extent permitted by law) For any damage or loss of any nature arising from its use. The material supplied is used entirely at the Recipient's own risk



All rights reserved. © British Crown Copyright 1970, 1983, 1986, 1988, 1999, 2000

DISCLAIMER Available to Malta Maritime Authority (Transport Malta) Under the terms and conditions of agreement HO 1427/020930/01. The UK Hydrographic Office makes the accompanying data

Whilst the UK Hydrographic Office has endeavoured to ensure

The material supplied is used entirely at the Recipient's own risk