







PORTS AND YACHTING DIRECTORATE

LOCAL NOTICE TO MARINERS No 037 of 2021

Our Ref: TM/PYD/0001/21

27 April 2021



Transport Malta

Malta Transport Centre Marsa, MRS 1917

Tel: (356) 2122 2203 (356) 2125 0365 Fax: Email: info.tm@transport.gov.mt

www.transport.gov.mt

Designated Restricted Areas

The Ports and Yachting Directorate, Transport Malta notifies mariners, owners of vessels and the general public that the following designated restricted areas to navigation have been established:

1) In II-Bajja ta' San Ġorġ, the area joining the points A, B, C, D and the intermediate coastline as shown on attached chart 1.

Points	Latitude (N)	Longitude (E)
Α	35° 55'.685	014° 29'.501
В	35° 55'.666	014° 29'.519
С	35° 55'.650	014° 29'.452
D	35° 55'.650	014° 29'.436

2) In II-Bajja ta' San Gorg, the area joining the points E, F, G, H and the intermediate coastline as shown on attached chart 2.

Points	Latitude (N)	Longitude (E)
E	35° 55'.575	014° 29'.570
F	35° 55'.586	014° 29'.585
G	35° 55'.590	014° 29'.598
Н	35° 55'.583	014° 29'.642









3) At II-Ponta ta' Dragunara, the area joining the points I, J, K, L and the intermediate coastline as shown on attached chart 3.

Points	Latitude (N)	Longitude (E)
I	35° 55'.527	014° 29'.679
J	35° 55'.499	014° 29'.704
K	35° 55'.499	014° 29'.672
L	35° 55'.459	014° 29'.617

4) In II-Bajja tal-Balluta, the area joining the points M, N, O, P and the intermediate coastline as shown on attached chart 4.

Points	Latitude (N)	Longitude (E)
М	35° 54'.931	014° 29'.627
N	35° 54'.931	014° 29'.650
0	35° 54'.898	014° 29'.650
Р	35° 54'.898	014° 29'.627

5) In II-Port ta' Marsamxett, the area joining the points Q, R, S, T and the intermediate coastline as shown on attached chart 5.

Points	Latitude (N)	Longitude (E)
Q	35° 53'.903	014° 30'.276
R	35° 53'.916	014° 30'.279
S	35° 53'.928	014° 30'.301
T	35° 53'.925	014° 30'.320

6) At Xatt L-Aħmar - Gozo, the area joining the points U, V and the intermediate coastline as shown on attached chart 6.

Points	Latitude (N)	Longitude (E)
U	36° 01'.143	014° 42'.726
V	36° 01'.145	014° 42'.726









Transport Malta

To always ensure safety, no vessel, craft or other object, whether equipped with an engine or not, is to enter these designated restricted areas. Furthermore, the use of fishing gear/implements is not allowed in these areas.

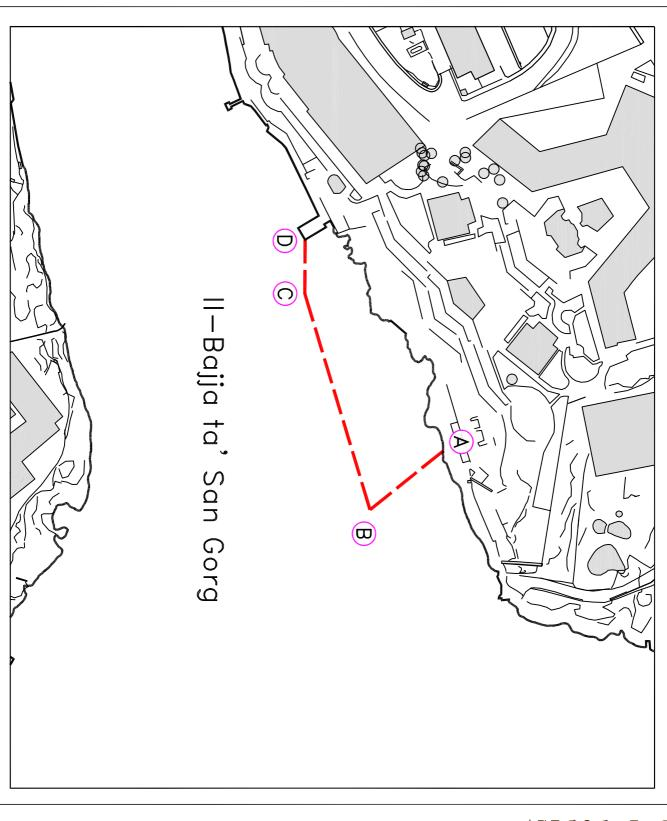
These designated restricted areas shall be in place from Saturday 1st May 2021 until Thursday 30th September 2021. They will be delineated by ropes which will be kept afloat by coloured marker floats and may be left in location up to 2 weeks after the closing date.

Mariners and owners of vessels moored within these designated restricted areas are advised to remove their vessels and mooring buoys immediately. Any vessels and mooring buoys left in these areas may be removed by the respective operators. No liability whatsoever will be borne by Transport Malta for any damage to vessels or any damage/loss of mooring buoys and ground tackle that are left in these areas.

Mariners are informed that it is prohibited to secure/moor any vessel, craft or object to any marker buoy, ropes and related gear delineating the designated restricted areas.

Position is referred to WGS 84 DATUM.

Chart Affected: **BA 177, 211, 2537, 2538**

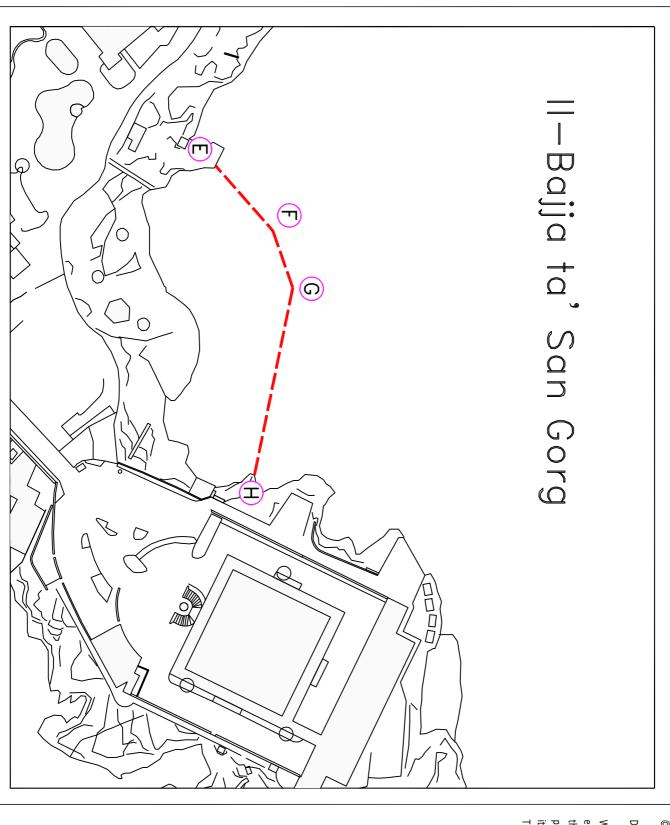


DISCLAIMER

Whilst the Ports and Yachting Directorate, Transport Malta has endeavoured to ensure that the material supplied is suitable for the purpose described, it accepts no liability (to the maximum extent permitted by law) for any damage or loss of any nature arising from its use.

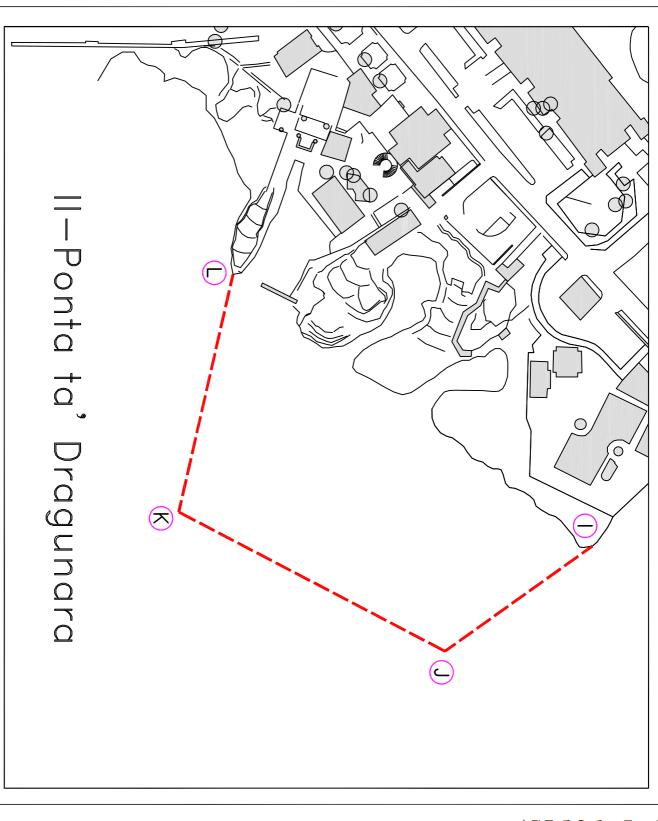
The material supplied is used entirely at the Recipient's own risk.

Chart 1



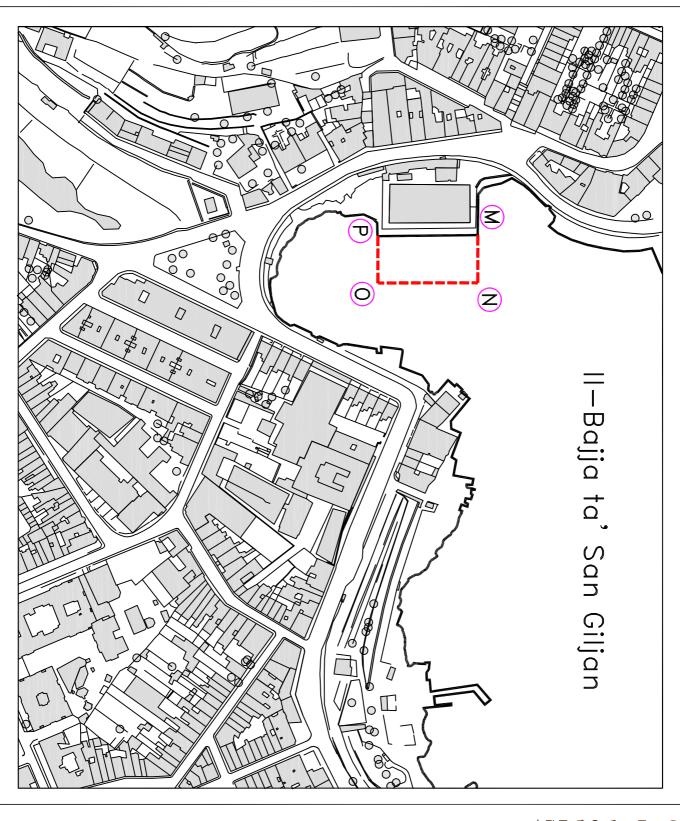
DISCLAIMER

Whilst the Ports and Yachting Directorate, Transport Malta has endeavoured to ensure that the material supplied is suitable for the purpose described, it accepts no liability (to the maximum extent permitted by law) for any damage or loss of any nature arising from its use.



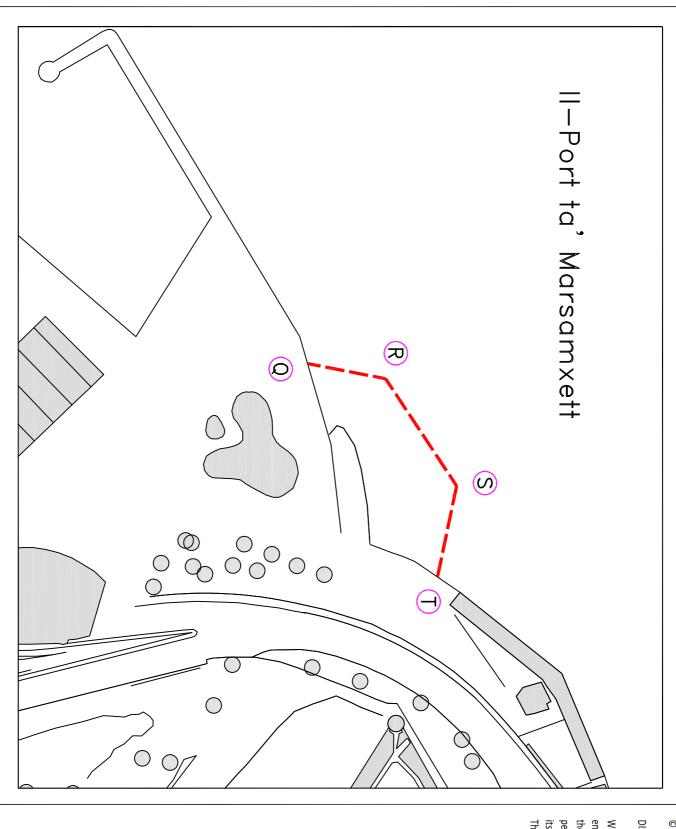
DISCLAIMER

Whilst the Ports and Yachting Directorate, Transport Malta has endeavoured to ensure that the material supplied is suitable for the purpose described, it accepts no liability (to the maximum extent permitted by law) for any damage or loss of any nature arising from its use.



DISCLAIMER

Whilst the Ports and Yachting Directorate, Transport Malta has endeavoured to ensure that the material supplied is suitable for the purpose described, it accepts no liability (to the maximum extent permitted by law) for any damage or loss of any nature arising from its use.

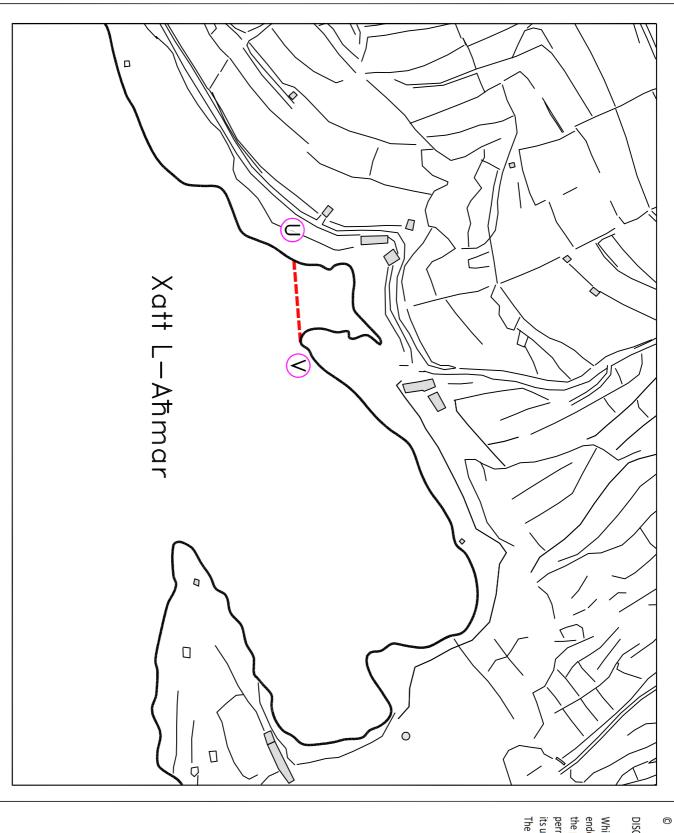


DISCLAIMER

Whilst the Ports and Yachting Directorate, Transport Malta has endeavoured to ensure that the material supplied is suitable for the purpose described, it accepts no liability (to the maximum extent permitted by law) for any damage or loss of any nature arising from its use.

The material supplied is used entirely at the Recipient's own risk.

Chart 5



DISCLAIMER

Whilst the Ports and Yachting Directorate, Transport Malta has endeavoured to ensure that the material supplied is suitable for the purpose described, it accepts no liability (to the maximum extent permitted by law) for any damage or loss of any nature arising from its use.