





PORTS AND YACHTING DIRECTORATE

LOCAL NOTICE TO MARINERS No 051 of 2021

Our Ref: **TM/PYD/0001/21**

14 May 2021



Transport Malta

Malta Transport Centre, Triq Pantar, Ħal Lija, LJA 2021 Malta

Tel: (356) 2122 2203 Fax: (356) 2125 0365 Email: info.tm@transport.gov.mt

www.transport.gov.mt

Further to Local Notice to Mariners No 037 of 2021 regarding Designated Restricted Areas

The Ports and Yachting Directorate, Transport Malta notifies mariners, owners of vessels and the general public that further to Local Notice to Mariners No 037 of 2021 regarding Designated Restricted Areas, the following areas have also been established as a designated restricted areas to navigation:

1) In Marsamxett Harbour (Ta' Xbiex area), the area joining the points 1A, 1B, 1C, 1D and the intermediate coastline as shown on attached chart 1.

Points	Latitude (N)	Longitude (E)
1A	35° 53'.946	014° 30'.044
1B	35° 53'.942	014° 30'.062
1C	35° 53'.889	014° 30'.045
1D	35° 53'.893	014° 30'.027

2) In Marsamxett Harbour (Valletta Water Polo Pitch area), the area joining the points 2A, 2B, 2C and the intermediate coastline as shown on attached chart 2.

Points	Latitude (N)	Longitude (E)
2A	35° 54'.070	014° 30'.638
2B	35° 54'.138	014° 30'.724
2C	35° 54'.130	014° 30'.733







Transport Malta

3) In the Grand Harbour (Rinella Bay area), the area joining the points 3A, 3B and the intermediate coastline as shown on attached chart 3.

Points	Latitude (N)	Longitude (E)
3A	35º 53'.656	014º 31'.629
3B	35º 53'.584	014º 31'.609

4) In the Grand Harbour (Kalkara Creek – Toqba area - Birgu), the area joining the points 4A, 4B, 4C, 4D and the intermediate coastline as shown on attached chart 4.

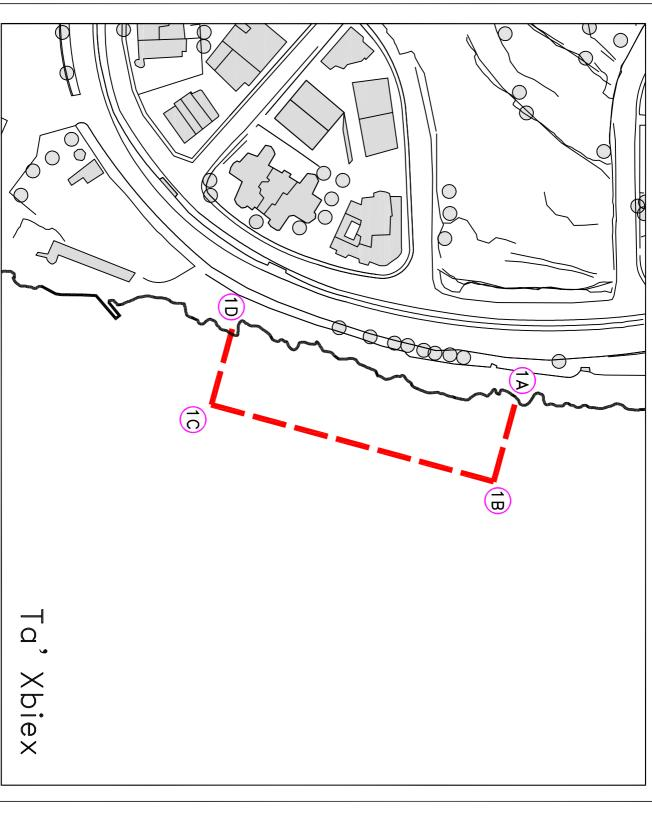
Points	Latitude (N)	Longitude (E)
4A	35º 53'.450	014º 31'.225
4B	35º 53'.452	014º 31'.228
4C	35º 53'.418	014º 31'.271
4D	35º 53'.411	014º 31'.263

These designated restricted areas shall be in place with immediate effect until Thursday 30th September 2021. They will be delineated by rope which will be kept afloat by coloured marker floats and may be left in location up to 2 weeks after the closing date.

All the information and restrictions mentioned in Local Notice to Mariners No 037 of 2021 will also apply to this area.

Position is referred to WGS 84 DATUM.

Chart Affected: BA 177

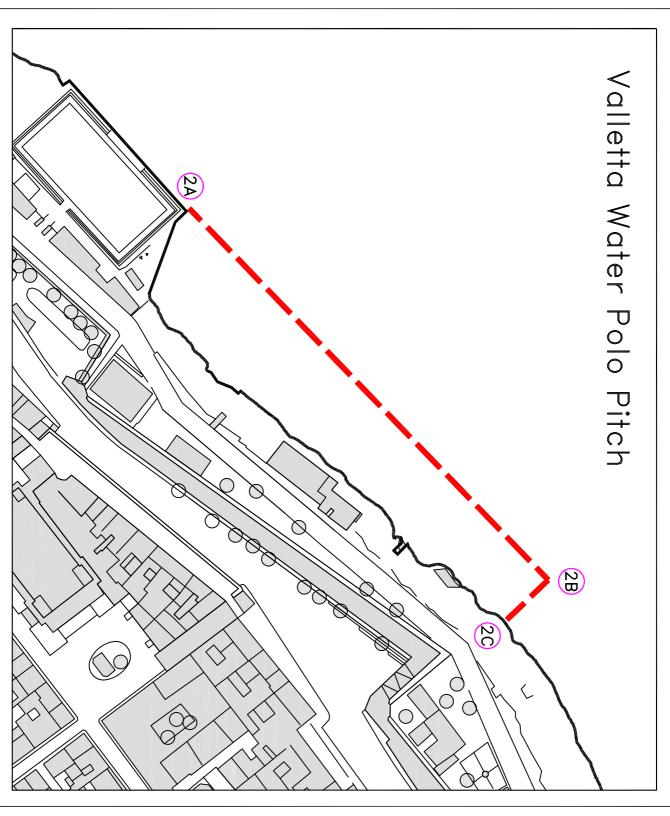


DISCLAIMER

Whilst the Ports and Yachting Directorate, Transport Malta has endeavoured to ensure that the material supplied is suitable for the purpose described, it accepts no liability (to the maximum extent permitted by law) for any damage or loss of any nature arising from its use.

The material supplied is used entirely at the Recipient's own risk.

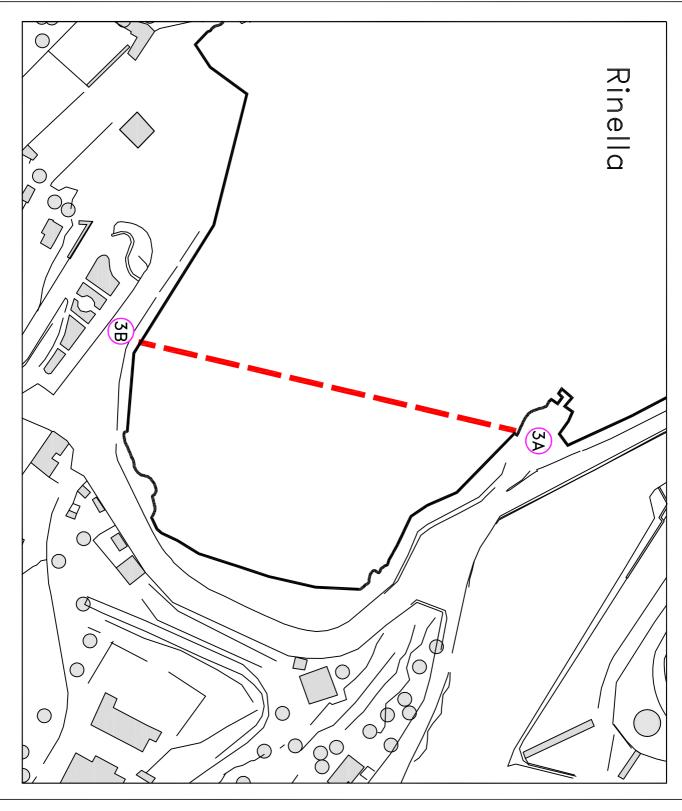
Chart 1



DISCLAIMER

Whilst the Ports and Yachting Directorate, Transport Malta has endeavoured to ensure that the material supplied is suitable for the purpose described, it accepts no liability (to the maximum extent permitted by law) for any damage or loss of any nature arising from its use.

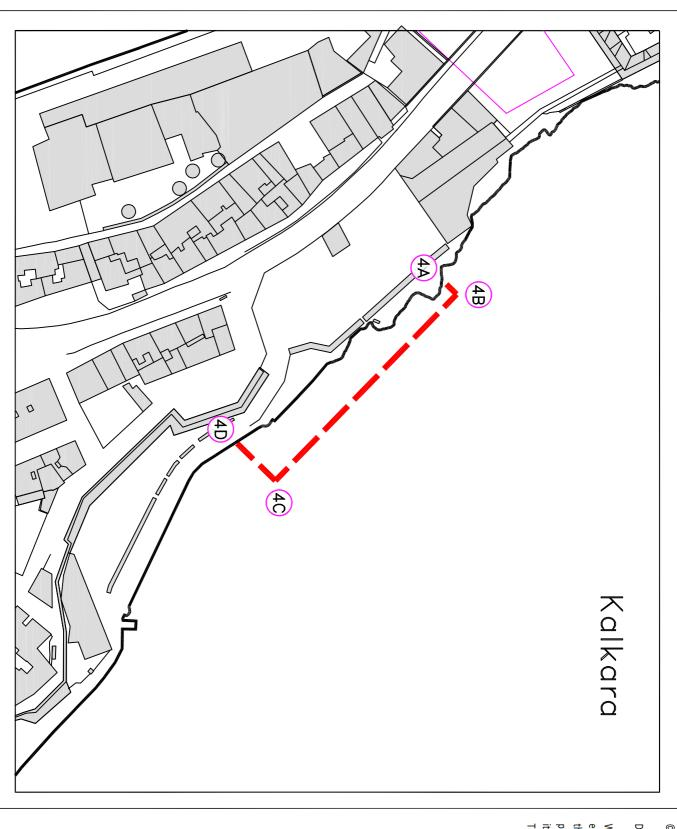
The material supplied is used entirely at the Recipient's own risk.



DISCLAIMER

Whilst the Ports and Yachting Directorate, Transport Malta has endeavoured to ensure that the material supplied is suitable for the purpose described, it accepts no liability (to the maximum extent permitted by law) for any damage or loss of any nature arising from its use.

The material supplied is used entirely at the Recipient's own risk.



DISCLAIMER

Whilst the Ports and Yachting Directorate, Transport Malta has endeavoured to ensure that the material supplied is suitable for the purpose described, it accepts no liability (to the maximum extent permitted by law) for any damage or loss of any nature arising from its use.

The material supplied is used entirely at the Recipient's own risk.