







LOCAL NOTICE TO MARINERS No 064 OF 2018

Our Ref: TM/PYD/83/97 Vol X

05 July 2018



Transport Malta

Malta Transport Centre Marsa, MRS 1917 Malta

Tel: (356) 2122 2203 Fax: (356) 2125 0365 Email: info.tm@transport.gov.mt

www.transport.gov.mt

Raft Moored at il-Qala tal-Mistra – Il-Bajja ta' San Pawl - 2018

The Ports and Yachting Directorate, Transport Malta, notifies mariners that the Zebbug Scout Group will be holding a Camp-A-Float at il-Qala tal-Mistra – Il-Bajja ta' San Pawl.

The Camp-A-Float consists of a man made raft complete with a tent on board.

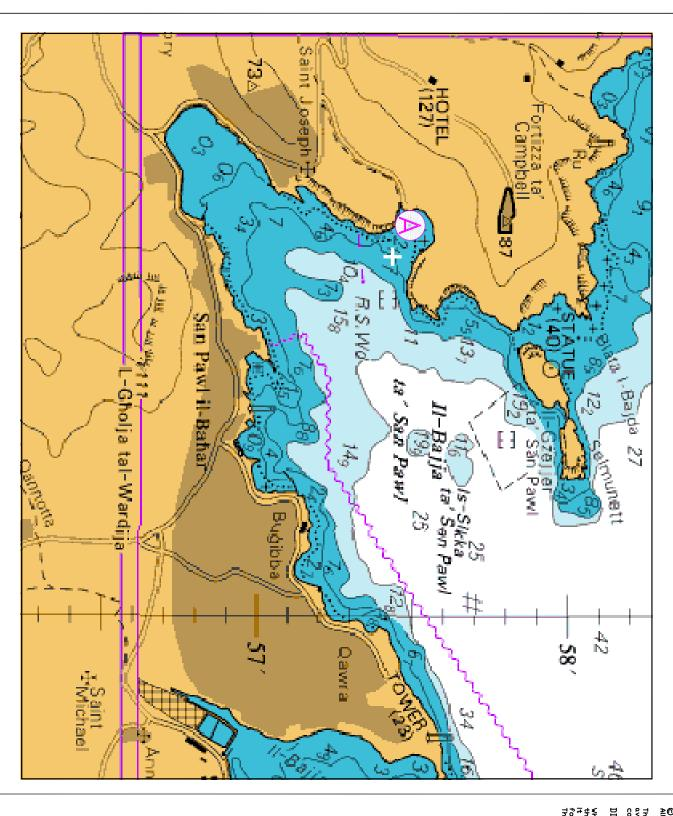
Weather permitting the raft will be moored at il-Qala tal-Mistra – Il Bajja ta' San Pawl as indicated in position "A", on the attached chart 1, between Wednesday 11th July 2018 at 1200 hours and Saturday 14th July 2018 at 2359 hours.

In case of bad weather conditions this event will take place at either II-Bajja tal-Gnejna, as indicated in position "B", on attached chart 2 or at ir-Ramla tal-Qortin as indicated in position "C", on attached chart 3, on the same dates and time.

All vessels navigating within the bay are requested to keep a sharp lookout, navigate with caution and at slow speed, and give the raft a wide berth.

Chart affected: BA 211, 2537 and 2538

Positions referred to WGS 84 DATUM



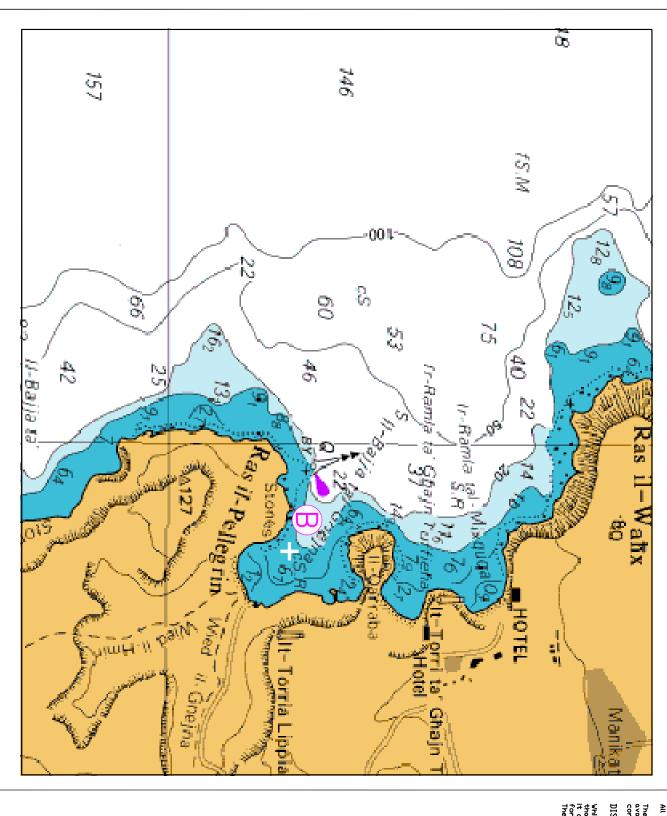
©British Crown Copyright 1970, 1983, 1986, 1988, 1999, 2000. All rights reserved

The UK Hydrographic Office makes the accompanying data available to Transport Malta under the terms and conditions of agreement HO 1427/020930/01.

DISCLAIMER

Whilst the UK Hydrographic Office has endeavoured to ensure that the material supplied is suitable for the purpose described, it accepts no lability (to the maximum extent permitted by law) for any damage or loss of any nature arising from its use. The material supplied is used entirely at the Recipient's own risk.

Chart 1



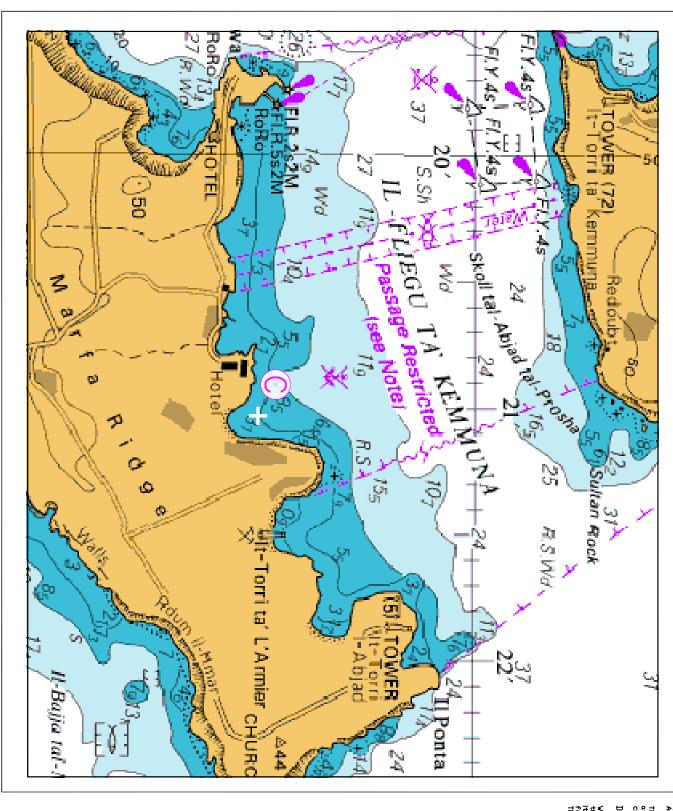
©British Crown Copyright 1970, 1983, 1986, 1988, 1999, 2000. All rights reserved

The UK Hydrographic Office makes the accompanying data available to Transport Malta under the terms and conditions of agreement HO 1427/020930/01.

DISCLAIMER

Whilst the UK Hydrographic Office has endeavoured to ensure that the material supplied is suitable for the purpose described, it accepts no lability (to the maximum extent permitted by (a*) for any damage or loss of any nature arising from its use. The material supplied is used entirely at the Recipient's own risk.

Chart 2



©British Crown Copyright 1970, 1983, 1986, 1988, 1999, 2000. All rights reserved

The UK Hydrographic Office makes the accompanying data available to Transport Malta under the terms and conditions of agreement HO 1427/020930/01.

DISCLAIMER

Whilst the UK Hydrographic Office has endeavoured to ensure that the material supplied is suitable for the purpose described, it accepts no liability (to the maximum extent permitted by law) for any damage or loss of any nature arising from its use. The material supplied is used entirely at the Recipient's own risk.

Chart 3